Serial Number

Nev-065722 A-C

UNITED STATES
DEPARTMENT OF THE INTERIOR
BUREAU OF LAND MANAGEMENT

State

Nevada

MINERAL REPORT



VALIDITY EXAMINATION OF THE RODEO FRACTION AND MARGARET #1 LODE MINING CLAIMS AND THE MARGARET PLACER MINING CLAIMS INVOLING APPLICATION FOR MINERAL SPRINGS LEASE NEV-053878

LOCATORS: GEORGE WALTER KERR (DEC.)
MARGARET E. KERR

(Title)

LANDS INVOLVED

T. 18 N., R. 20 E., M.D.M. Sec. 33: NEŽNWŽ

> August 3, 1965 (Date)

By
Stanley Y. Shepard
Valuation Engineer (mining)

Approved

Lands Involved:

T. 18 N., R. 20 E., MDM - Sec. 33: NE 2NW 2

involving the Rodeo Fraction and Margaret #1 Lode mining claims and the Margaret placer mining claim.

Summary and Recommendations:

The subject mining claims are null and void <u>ab initio</u> as they were located subsequent to Executive Order 5389 of July 7, 1930 which withdrew, from settlement, location, sale, or entry, land containing hot springs or spring waters of which possess curative properties (R.S. 2578; 43 U.S.C. 1201; 43CFR 2321.1-2(a)).

### Introduction:

The purpose of this report is to determine the validity of mining claims involved on the subject lands in order to further process Hot Springs Lease Application Nev-053878.

Two active steam wells were found on the NE NW Sec. 33 and a steam bath or hot mineral water resort lies to the north and adjoining this 40 acre parcel. The area has been long noted for its hot springs action and it first referred to in geological literature by LAUR (1863).

During a field examination of the property, buildings and mining development work was found. These improvements were erected by other than the subject claimant.

However, Rodeo-Wilshire Corporation is presently leasing the parcel to an explosives manufacture. This plant is operated by Roger Byers under the name of Engineering Explosives Co. and appears to be a possible trespass.

George Walter Kerr, now deceased, was president of Rodeo-Wilshire Corporation. It appears this company was formed around the geothermal potential of the subject property. James O. Greenan, now deceased, was a mining engineer and was acquainted with Mr. and Mrs. Kerr (seeNev-065721 A-B).

Mrs. Margaret E. Kerr was contacted by telephone in Berkeley, California and she referred the matter to:

- 1.) J. C. Beazley 200 Court Street Reno, Nevada
- 2.) Norman Biltz 103 Mill Street Reno, Nevada

Mr. Beazley, business manager for Rodeo-Wildhire Corporation stated that this company was the sole owner of the subject claims.

The officers of the Rodeo-Wilshire Corporation as recorded with the Secretary of State of Nevada is as follows:

President:

George W. Kerr

Vice President:

Norman Biltz

Sec. and Treasurer: J. C. Beazley and Resident Agent

Director:

E. L. Cord

#### Status:

T. 18 N., R. 20 E., M.D.M. sec. 33, NE NW public domain

Withdrawals:

Nev-061128 BLMO 8/5/63 withdrawal, Hot Springs,

Executive Order 5389.

Rights-of-Way:

Power Site Classification #270, 50' centerline

Act of 6/18/20, Nev-042763.

Truckee River General Electric (now Sierra Pacific Power Co.) CC-05799, Approved 10/16/13.

Applications:

Lease application under Executive Order 5389,

Nev-053878.

Conflicts:

Mining claims conflict with Executive Order 5389.

### Mining Claims:

The Rodeo Fraction lode claim was located by George Walter Kerr on September 22, 1959 and recorded on September 22, 1959 in vol. 23, page 339.

The Margaret #1 lode and the Margaret palcer mining claims were located by Margaret E. Kerr on October 13, 1949 and recorded on October 15, 1949 in vol. W, pages 535 and 536, respectively.

All the above located in the NE NW Sec. 33, T. 18 N., R. 20 E., MDM and recorded in the mining records of Washoe County, Nevada.

### Ownership:

It therefore appears the following persons have an interest in the subject claims:

- 1.) Mrs. Margaret E. Kerr 2524 Benvenue Ave. Berkeley, California
- 2.) Rodeo Wilshire Corporation 200 Court Street Reno, Nevada

Conclusions and Recommendations:

It is concluded the subject land lies within the purview of Executive Order 5389 and the Rodeo Fraction and Margaret #1 lode mining claims and the Margaret placer mining claim are invalid from inception.

It is, therefore, recommended the subject mining claims be declared null and void <u>ab initio</u> and allow further processing of the lease application

Stanley y. Shefare

m 4-1399 e 1958)

# UNITED STATES DEPARTMENT OF THE INTERIOR BUREAU OF LAND MANAGEMENT

Bur of Land Management MAR 31 1965 STATE OFFICE

Reference Case Number(s)

065722 -A

# MINING CLAIM LOCATION ABSTRACT

	TO CONTINUE DO STATE OF THE STA	
Name of Claim Rodeo Fraction Lods LOPE		Kind Lode
State Nevada	County	Mining District Steamboat
Lagatora		

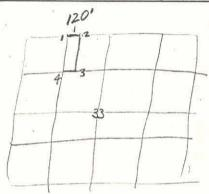
Locators 103 Mill Street DECEASED - ACCORDING Reno, Nevada TO ATTY. PARKER ADKISSON

George Walter Kerr Pusident of Rodes Wilshine Co. RECORDED 200 COURT STREET

P. 1. C. 1964 RENO, NEV.

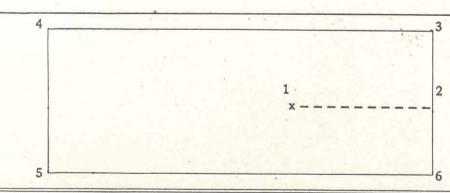
Present Claimant	Address		
George Walter Kerr	Reno, Nevada	3	
e of Location September 22, 1959	Record Date  SEPT. 22, 1959	Vol. 23	Page 339
Date of Amended Location		Vol.	Page

Description and Ties to Natural Monuments



Section 33 , Township 18N , F	Range 20 E , MDM	Meridia
Proofs of Labor (Year, Book, Page)  1960 - 23- 629  1961 - 25- 168  1962 - 26-253	1963 - 27/22 } for MARG. # 1 & MICHAEL # 1 ALSO 1964 - 27/597 } P. of L. My GEORGE E. MILLER LE	SSEE

insfers and other Record Data (Date, Book, Page)



Abstracted by

Alexander M. Peterson

Date

June 21, 1963

Bur of Land Management

rm 4-1399 ine 1958) UNITED STATES
DEPARTMENT OF THE INTERIOR
BUREAU OF LAND MANAGEMENT

MAR 31 1985

10:73 A. I.L Reference Case Number(s)

065722-B

## MINING CLAIM LOCATION ABSTRACT

Name of Claim

Margaret #1

State

Nevada

Mining District
Steamboat

Locators

Margaret E. Kerr 1374 So. Virginia Street Reno, Nevada

2524 BENVENUE AVE BERKELEY; CALIF. 94704

Present Claimant	Address	30	
Margaret E. Kerr	1374 So. Va. St. Reno, Nevada		
Date of Location Oct 13, 1949	Record Date Oct. 15, 1949	Vol.	Page 535
Date of Amended Location		Vol.	Page

Description and Ties to Natural Monuments

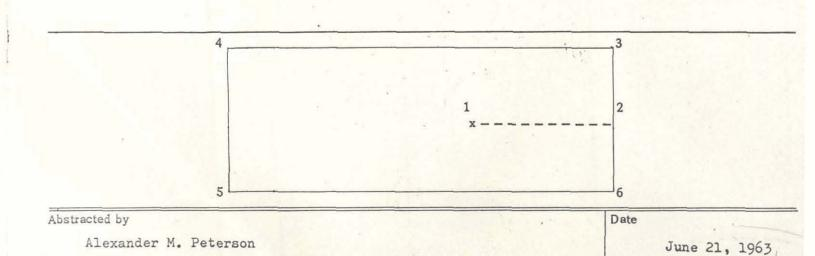
General trend of claim is north-south. The northeast corner is 600ft. west of the northeast corner of the NE%NW% sec. 33, T. 18 N., R. 20 E.

Claim size 600' x 1500'

Section, Township,	20 E Range,	MDM		Meridian
Proofs of Labor (Year, Book, Page) 1950 - x - 154 1951 - x - 310 1952 - x - 501 1953 - y - 433	1954 - z - 142 1955 - 9 - 304 1956 - 17- 135 1957 - 19- 436	1958 - 21 - 260 1959 - 22 - 493 1960 - 23 - 627 1961 - 25 - 168	1962 - 26 - 253 1963 - 27 - 22 1969 - 27 - 597	

ransfers and other Record Data (Date, Book, Page)

Rodeo Wilshire Co. & Blomquist Oil Service Co. (George W. Kerr)



Bur of Land Managament

n 4-1399 e 1958)

Name of Claim

UNITED STATES DEPARTMENT OF THE INTERIOR BUREAU OF LAND MANAGEMENT

MAR 31 1965

10 Reference Case Number(s)

Kind

MINING	CLAIM	LOCATION	ABSTRACT

STATE CHICE

.065722 -C

GPO 944443

State New.	County	shoe .	Mining District
Locators			
mar garet	E, Ken	Reno, new	iginia St.
		Remo neer	
		,,,,,,,,,,,,,,,,,,,,,,,,,,,,,,,,,,,,,,,	
			P THE S
Present Claimant		Address	2
Same	2	Same	
e of Location Oct.	3 1940	Record Date 0 ct . 15 1949	Vol. Page 36
Date of Amended Location	11147	104.115,1149	Vol. Page
Description and Ties to Natural M	onuments		
1/2			
E'2 NE 4	nwy, Sec	,33, T. 18N.	, R. ZOE.
,	(-)		· ·
(1) Should be	(NEW WX)		
Showing so	Auto		
Section 30, Township 181	11 20 =	mDm	4
		THE PPE	Meridian
Proofs of Labor (Year, Book, Pa	ge)		
175/ - 8 - 511			¥ 90
nsfers and other Record Data	(Date, Book, Page)	*	
			* * * * * * * * * * * * * * * * * * *
4			3
		1	2
		x	-
5			6
Abstracted by writer?	coupled by		Date
ww.		2	T T